





10 Bay TFC2K 98.1MHz

October 2015



BEXT, Inc. reserves the right to change, without prior notice, the information contained on this datasheet. While every effort is made to ensure that the details are correct at time of print, BEXT, Inc., cannot be held responsible for any error(s).

General data of antenna System

TX station Site Name

System of coordinates WGS84

Latitude -04°21'22.296" Latitude 00°00'05.703"

Ground level a.s.l. (m) 1.0 Antenna system height (m) 20.0 Transmitter power(Watt) 1.000 Carrier wave frequency (MHz) 98.100 Antenna system central frequency (MHz) 98.100 Antenna base diagrams type 1 TFC2K Polarization (H/V/C/X) С Transmitting cable attenuation (dB) 0.0 Additional attenuations(dB) 0.0 Base diagrams sectors (T = All, F = Front) Т Velocity factor of cables to Antennas (0÷1) 1.00 Coordinate System(C = cartesian, P = polar) Р Mast side / diameter(cm) 0.0 Mast cross section (T/Q/C) Q Structure rotation w.r.t. North (°) 0.0 Mast rotation w.r.t. North (°) 0.0

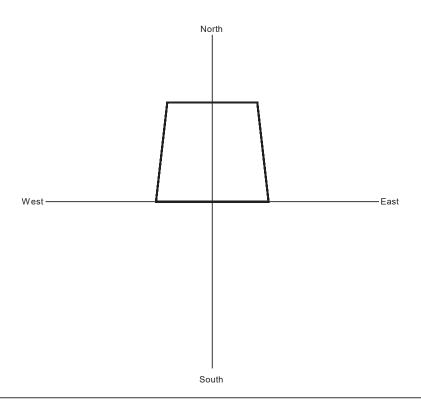
Information about antennas used in the System

Antenna Telecom Manufacturer TFC2K Antenna model Band start(MHz) 87 Band stop(MHz) 108 diagrams Frequency(MHz) 98.1 Polariz (H/V/C/X) С Vertical dist (cm) 320 Height (cm) 250 Width (cm) 170 Thickness (cm) 150 80 Weight (Kg) Maximum power (KW) 4 Gain (dBd) -3.4 70 North E.C. (cm) East E.C. (cm) 0 0 Return loss (dB) R.C.Phase (°) 0

Geometrical and electrical data of antenna System

	Power (%)	Tilt (°)	Az. (°/N)	F	Phase (°)	V dist. (m)	Scr-d (cm)	Scr-Az (°/N)	Rot. (1÷4)	Type (1÷2)	L cables (cm)	Car. phase (°)
1	10.000	0	0	0	+0.0	11.70	0.0	0.0	1	1	0.0	0.0
2	10.000	0	0	0	+0.0	9.10	0.0	0.0	1	1	0.0	0.0
3	10.000	0	0	0	+0.0	6.50	0.0	0.0	1	1	0.0	0.0
4	10.000	0	0	0	+0.0	3.90	0.0	0.0	1	1	0.0	0.0
5	10.000	0	0	0	+0.0	1.30	0.0	0.0	1	1	0.0	0.0
6	10.000	0	0	0	+0.0	-1.30	0.0	0.0	1	1	0.0	0.0
7	10.000	0	0	0	+0.0	-3.90	0.0	0.0	1	1	0.0	0.0
8	10.000	0	0	0	+0.0	-6.50	0.0	0.0	1	1	0.0	0.0
9	10.000	0	0	0	+0.0	-9.10	0.0	0.0	1	1	0.0	0.0
10	10.000	0	0	0	+0.0	-11.70	0.0	0.0	1	1	0.0	0.0

Plan of antenna system



Side of antenna system



Antennas arrays data

Note: calculation of single antennas arrays data (without taking into account mutual effects)

A. Antennas array azimuth (°/N)	0
B. Number of antennas	10
C. Nominal power supply (W)	1.00
D. Losses (addit. + cables) (dB)	0.0
E. Effective power supply (W)	1.00
F. Theor. maximum gain (dBd)	6.60
G. Distribution losses (dB)	0.00
H. Nominal max gain F - G (dBd)	6.60
I. Compensation losses (dB)	0.01
J. Effec. max gain H - I (dBd)	6.59
K. Effec. max gain (times)	4.56
L. Effec. max power E * K (KW)	0.0046
M. Max power depr. angle (°)	0.0
N. Max power az. angle (°)	66

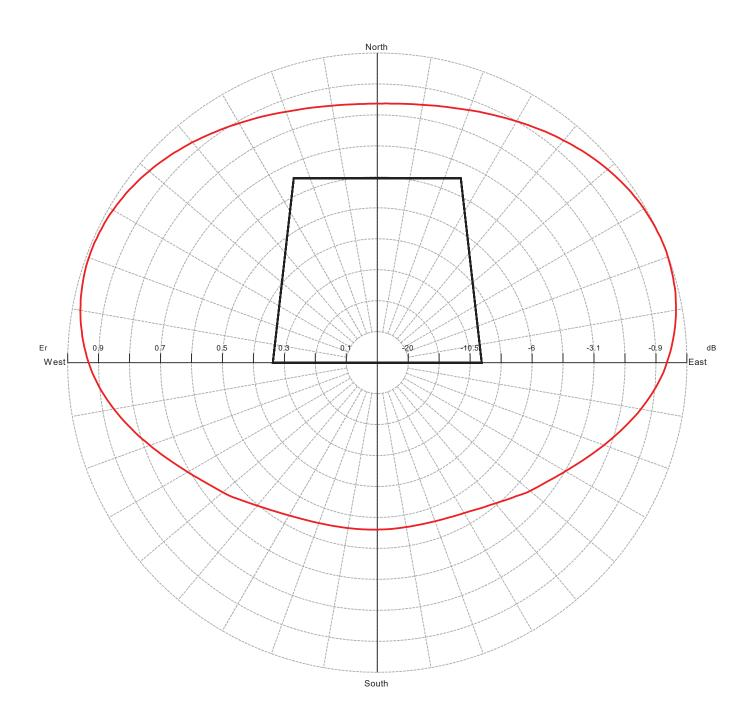
Diagram in dBK calculated at horizon

Az. (°/N)	dBK						
0	-25.0	90	-24.0	180	-28.8	270	-24.0
10	-24.9	100	-24.7	190	-28.7	280	-23.6
20	-24.6	110	-25.6	200	-28.6	290	-23.5
30	-24.3	120	-26.5	210	-28.3	300	-23.5
40	-24.0	130	-27.2	220	-27.8	310	-23.8
50	-23.7	140	-27.9	230	-27.1	320	-24.1
60	-23.5	150	-28.4	240	-26.4	330	-24.4
70	-23.4	160	-28.7	250	-25.6	340	-24.7
80	-23.6	170	-28.8	260	-24.7	350	-24.9

Diagram in dBK calculated at horizon (without -20dB\'s lower limit vs maximum power)

Az. (°/N)	dBK						
0	-25.0	90	-24.0	180	-28.8	270	-24.0
10	-24.9	100	-24.7	190	-28.7	280	-23.6
20	-24.6	110	-25.6	200	-28.6	290	-23.5
30	-24.3	120	-26.5	210	-28.3	300	-23.5
40	-24.0	130	-27.2	220	-27.8	310	-23.8
50	-23.7	140	-27.9	230	-27.1	320	-24.1
60	-23.5	150	-28.4	240	-26.4	330	-24.4
70	-23.4	160	-28.7	250	-25.6	340	-24.7
80	-23.6	170	-28.8	260	-24.7	350	-24.9

Horizontal diagram at 0.0° tilt (Total Antenna)



-0.0° tilt (Total Antenna), Gain (dBd): 6.59 ERP E.Max(KW): 0.005 ERP E.Max(KW): 0.005

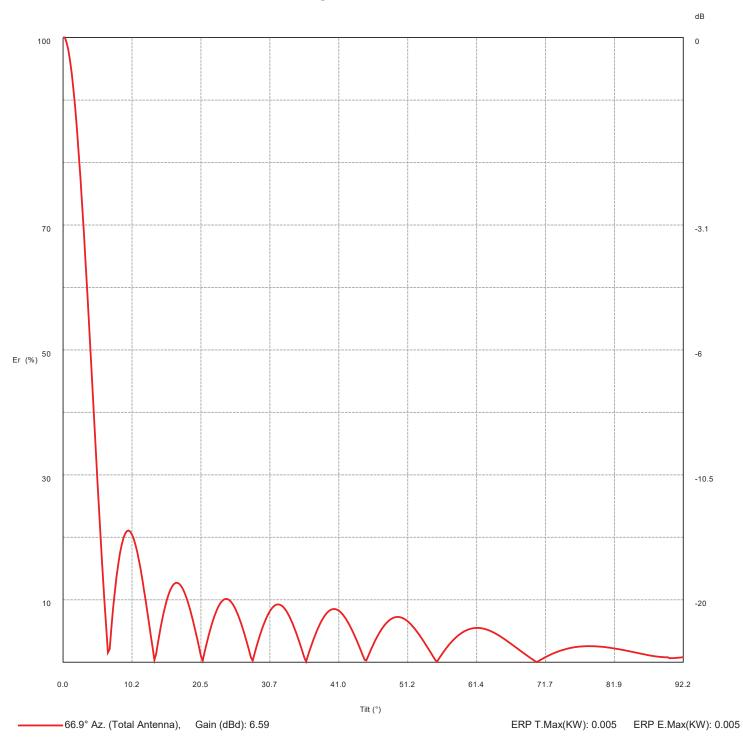
Horizontal diagram at 0.0° tilt (Total Antenna)

Az (°)	Er (%)	ERP (W)	Az (°)	Er (%)	ERP (W)	Az (°)	Er (%)	ERP (W)
0.0	83.7	3.2	60.0	99.4	4.5	120.0	70.2	2.2
1.0	83.7	3.2	61.0	99.5	4.5	121.0	69.5	2.2
2.0	83.8	3.2	62.0	99.7	4.5	122.0	68.8	2.2
3.0	83.8	3.2	63.0	99.8	4.5	123.0	68.2	2.1
4.0	83.8	3.2	64.0	99.9	4.5	124.0	67.6	2.1
5.0	83.9	3.2	65.0	99.9	4.5	125.0	67.0	2.0
6.0	84.0	3.2	66.0	100.0	4.6	126.0	66.5	2.0
7.0	84.1	3.2	67.0	100.0	4.6	127.0	66.0	2.0
8.0	84.2	3.2	68.0	100.0	4.6	128.0	65.4	2.0
9.0	84.4	3.3	69.0	100.0	4.6	129.0	64.9	1.9
10.0	84.5	3.3	70.0	99.9	4.5	130.0	64.5	1.9
11.0	84.7	3.3	71.0	99.8	4.5	131.0	63.9	1.9
12.0	84.9	3.3	72.0	99.7	4.5	132.0	63.3	1.8
13.0	85.1	3.3	73.0	99.5	4.5	133.0	62.8	1.8
14.0	85.3	3.3	74.0	99.4	4.5	134.0	62.2	1.8
15.0	85.5	3.3	75.0	99.2	4.5	135.0	61.7	1.7
16.0	85.7	3.3	76.0	99.1	4.5	136.0	61.2	1.7
17.0	86.0	3.4	77.0	98.9	4.5	137.0	60.7	1.7
18.0	86.2	3.4	78.0	98.5	4.4	138.0	60.2	1.7
19.0	86.5	3.4	79.0	98.3	4.4	139.0	59.7	1.6
20.0	86.8	3.4	80.0	97.9	4.4	140.0	59.3	1.6
21.0	87.1	3.5	81.0	97.6	4.3	141.0	58.9	1.6
22.0	87.4	3.5	82.0	97.3	4.3	142.0	58.5	1.6
23.0	87.7	3.5	83.0	96.9	4.3	143.0	58.2	1.5
24.0	88.0	3.5	84.0	96.5	4.2	144.0	57.9	1.5
25.0	88.3	3.6 3.6	85.0 86.0	96.1 95.6	4.2 4.2	145.0	57.5	1.5
26.0	88.6					146.0	57.2	1.5
27.0 28.0	88.9 89.3	3.6 3.6	87.0 88.0	95.2 94.6	4.1 4.1	147.0 148.0	56.9 56.6	1.5 1.5
29.0	89.6	3.7	89.0	94.1	4.0	149.0	56.3	1.4
30.0	90.1	3.7	90.0	93.5	4.0	150.0	56.1	1.4
31.0	90.4	3.7	91.0	93.0	3.9	151.0	55.9	1.4
32.0	90.7	3.7	92.0	92.4	3.9	152.0	55.7	1.4
33.0	91.1	3.8	93.0	91.8	3.8	153.0	55.5	1.4
34.0	91.4	3.8	94.0	91.1	3.8	154.0	55.3	1.4
35.0	91.8	3.8	95.0	90.4	3.7	155.0	55.1	1.4
36.0	92.3	3.9	96.0	89.6	3.7	156.0	55.0	1.4
37.0	92.6	3.9	97.0	88.9	3.6	157.0	54.9	1.4
38.0	93.0	3.9	98.0	88.1	3.5	158.0	54.8	1.4
39.0	93.3	4.0	99.0	87.3	3.5	159.0	54.6	1.4
40.0	93.6	4.0	100.0	86.4	3.4	160.0	54.5	1.4
41.0	94.1	4.0	101.0	85.6	3.3	161.0	54.4	1.4
42.0	94.4	4.1	102.0	84.8	3.3	162.0	54.3	1.3
43.0	94.7	4.1	103.0	83.9	3.2	163.0	54.3	1.3
44.0	95.2	4.1	104.0	83.0	3.1	164.0	54.2	1.3
45.0	95.5	4.2	105.0	82.2	3.1	165.0	54.1	1.3
46.0	95.8	4.2	106.0	81.3	3.0	166.0	54.1	1.3
47.0	96.2	4.2	107.0	80.5	3.0	167.0	54.0	1.3
48.0	96.5	4.2	108.0	79.6	2.9	168.0	54.0	1.3
49.0	96.8	4.3	109.0	78.8	2.8	169.0	53.9	1.3
50.0	97.2	4.3	110.0	77.9	2.8	170.0	53.9	1.3
51.0	97.4	4.3	111.0	77.0	2.7	171.0	53.9	1.3
52.0	97.7	4.4	112.0	76.2	2.6	172.0	53.9	1.3
53.0	97.9	4.4	113.0	75.4	2.6	173.0	53.9	1.3
54.0	98.2	4.4	114.0	74.6	2.5	174.0	53.9	1.3
55.0	98.5	4.4	115.0	73.8	2.5	175.0	53.9	1.3
56.0	98.7	4.4	116.0	73.1	2.4	176.0	53.9	1.3
57.0	98.9	4.5	117.0	72.3	2.4	177.0	53.9	1.3
58.0	99.1	4.5	118.0	71.5	2.3	178.0	53.9	1.3
59.0	99.3	4.5	119.0	70.8	2.3	179.0	53.9	1.3

Horizontal diagram at 0.0° tilt (Total Antenna)

Az (°)	Er (%)	ERP (W)	Az (°)	Er (%)	ERP (W)	Az (°)	Er (%)	ERP (W)
180.0	54.0	1.3	240.0	70.7	2.3	300.0	98.5	4.4
181.0	54.0	1.3	241.0	71.3	2.3	301.0	98.4	4.4
182.0	54.0	1.3	242.0	72.0	2.4	302.0	98.2	4.4
183.0	54.0	1.3	243.0	72.7	2.4	303.0	97.9	4.4
184.0	54.0	1.3	244.0	73.5	2.5	304.0	97.8	4.4
185.0	54.1	1.3	245.0	74.2	2.5	305.0	97.6	4.3
186.0	54.1	1.3	246.0	75.0	2.6	306.0	97.3	4.3
187.0	54.1	1.3	247.0	75.8	2.6	307.0	97.1	4.3
188.0	54.1	1.3	248.0	76.5	2.7	308.0	96.8	4.3
189.0	54.2	1.3	249.0	77.4	2.7	309.0	96.5	4.2
190.0	54.3	1.3	250.0	78.1	2.8	310.0	96.2	4.2
190.0	54.3	1.3	251.0	78.9	2.8	311.0	95.9	4.2
192.0	54.4	1.3	252.0	79.8	2.9	312.0	95.6	4.2
193.0	54.4	1.4	253.0	80.6	3.0	313.0	95.3	4.2
194.0	54.5	1.4	254.0	81.5	3.0	314.0	95.0	4.1
						315.0	94.6	4.1
195.0	54.6	1.4	255.0	82.2	3.1	1		
196.0	54.7	1.4	256.0	83.1	3.1	316.0	94.3	4.1
197.0	54.8	1.4	257.0	84.0	3.2	317.0	93.9	4.0
198.0	54.9	1.4	258.0	84.8	3.3	318.0	93.5	4.0
199.0	55.0	1.4	259.0	85.6	3.3	319.0	93.2	4.0
200.0	55.1	1.4	260.0	86.4	3.4	320.0	92.9	3.9
201.0	55.3	1.4	261.0	87.2	3.5	321.0	92.5	3.9
202.0	55.5	1.4	262.0	88.0	3.5	322.0	92.2	3.9
203.0	55.6	1.4	263.0	88.7	3.6	323.0	91.7	3.8
204.0	55.7	1.4	264.0	89.4	3.6	324.0	91.4	3.8
205.0	55.9	1.4	265.0	90.2	3.7	325.0	91.0	3.8
206.0	56.1	1.4	266.0	90.8	3.8	326.0	90.7	3.7
207.0	56.3	1.4	267.0	91.4	3.8	327.0	90.4	3.7
208.0	56.5	1.5	268.0	92.1	3.9	328.0	89.9	3.7
209.0	56.7	1.5	269.0	92.7	3.9	329.0	89.6	3.7
210.0	57.0	1.5	270.0	93.2	4.0	330.0	89.3	3.6
211.0	57.3	1.5	271.0	93.8	4.0	331.0	88.9	3.6
212.0	57.5	1.5	272.0	94.2	4.0	332.0	88.6	3.6
213.0	57.8	1.5	273.0	94.7	4.1	333.0	88.3	3.6
214.0	58.1	1.5	274.0	95.2	4.1	334.0	88.0	3.5
215.0	58.5	1.6	275.0	95.6	4.2	335.0	87.7	3.5
216.0	58.8	1.6	276.0	95.9	4.2	336.0	87.4	3.5
217.0	59.1	1.6	277.0	96.4	4.2	337.0	87.1	3.5
218.0	59.5	1.6	278.0	96.7	4.3	338.0	86.8	3.4
219.0	59.9	1.6	279.0	97.1	4.3	339.0	86.5	3.4
220.0	60.3	1.7	280.0	97.4	4.3	340.0	86.2	3.4
221.0	60.7	1.7	281.0	97.6	4.3	341.0	86.0	3.4
222.0	61.2	1.7	282.0	97.9	4.4	342.0	85.7	3.3
223.0	61.6	1.7	283.0	98.2	4.4	343.0	85.5	3.3
224.0	62.1	1.8	284.0	98.3	4.4	344.0	85.3	3.3
225.0	62.6	1.8	285.0	98.5	4.4	345.0	85.1	3.3
226.0	63.1	1.8	286.0	98.7	4.4	346.0	84.9	3.3
227.0	63.7	1.9	287.0	98.9	4.5	347.0	84.7	3.3
228.0	64.2	1.9	288.0	99.0	4.5	348.0	84.5	3.3
229.0	64.7	1.9	289.0	99.1	4.5	349.0	84.4	3.3
230.0	65.1	1.9	290.0	99.1	4.5	350.0	84.2	3.2
231.0	65.6	2.0	291.0	99.2	4.5	351.0	84.1	3.2
232.0	66.1	2.0	292.0	99.2	4.5	352.0	84.0	3.2
233.0	66.5	2.0	293.0	99.2	4.5	353.0	83.9	3.2
234.0	67.1	2.1	294.0	99.1	4.5	354.0	83.8	3.2
235.0	67.6	2.1	295.0	99.1	4.5	355.0	83.8	3.2
236.0	68.2	2.1	296.0	99.0	4.5	356.0	83.8	3.2
237.0	68.8	2.2	297.0	99.0	4.5	357.0	83.7	3.2
238.0	69.4	2.2	298.0	98.9	4.5	358.0	83.7	3.2
239.0	70.0	2.2	299.0	98.7	4.4	359.0	83.7	3.2
200.0	, 0.0	2.2		55.7	тт			J.2

Vertical diagram at an azimuth of 66.9°



Vertical diagram at an azimuth of 66.9°

Dep (°)	Er (%)	ERP (W)	Dep (°)	Er (%)	ERP (W)	Dep (°)	Er (%)	ERP (W)
0.0	100.3	4.6	15.4	9.8	0.0	30.7	8.2	0.0
0.3	100.0	4.5	15.6	10.7	0.1	31.0	8.6	0.0
0.5	99.2	4.5	15.9	11.4	0.1	31.2	8.9	0.0
0.8	98.0	4.4	16.1	12.0	0.1	31.5	9.1	0.0
1.0	96.3	4.2	16.4	12.4	0.1	31.7	9.2	0.0
1.3	94.2	4.0	16.6	12.6	0.1	32.0	9.2	0.0
1.5	91.7	3.8	16.9	12.7	0.1	32.3	9.2	0.0
1.8	88.7	3.6	17.2	12.6	0.1	32.5	9.0	0.0
2.0 2.3	85.4 81.7	3.3 3.0	17.4 17.7	12.4 12.0	0.1 0.1	32.8 33.0	8.8 8.4	0.0 0.0
2.6	81.7 77.7	3.0 2.7	17.7	12.0	0.1	33.3	8.0	0.0
2.8	73.4	2.4	18.2	10.8	0.1	33.5	7.5	0.0
3.1	68.9	2.2	18.4	10.0	0.0	33.8	6.9	0.0
3.3	64.2	1.9	18.7	9.1	0.0	34.0	6.3	0.0
3.6	59.3	1.6	18.9	8.1	0.0	34.3	5.6	0.0
3.8	54.2	1.3	19.2	7.0	0.0	34.6	4.9	0.0
4.1	49.1	1.1	19.5	5.9	0.0	34.8	4.1	0.0
4.4	43.9	0.9	19.7	4.7	0.0	35.1	3.3	0.0
4.6	38.8	0.7	20.0	3.5	0.0	35.3	2.5	0.0
4.9	33.6	0.5	20.2	2.2	0.0	35.6	1.6	0.0
5.1	28.6	0.4	20.5	1.0	0.0	35.8	0.8	0.0
5.4	23.6	0.3	20.7	0.2	0.0	36.1	0.1	0.0
5.6	18.8	0.2	21.0	1.5	0.0	36.4	1.0	0.0
5.9	14.1	0.1	21.2	2.6	0.0	36.6	1.8	0.0
6.1	9.7	0.0	21.5	3.8	0.0	36.9	2.6	0.0
6.4	5.5	0.0	21.8	4.8	0.0	37.1	3.4	0.0
6.7	1.5	0.0	22.0	5.8	0.0	37.4	4.1	0.0
6.9	2.1	0.0	22.3	6.7	0.0	37.6	4.8	0.0
7.2	5.5	0.0	22.5	7.5	0.0	37.9	5.5	0.0
7.4	8.5	0.0	22.8	8.2	0.0	38.1	6.1	0.0
7.7	11.3	0.1	23.0	8.8	0.0	38.4	6.6	0.0
7.9	13.7	0.1	23.3	9.3	0.0	38.7	7.1	0.0
8.2	15.7	0.1	23.6	9.7	0.0	38.9	7.5	0.0
8.4	17.5	0.1	23.8	10.0	0.0	39.2	7.9	0.0
8.7	18.8 19.9	0.2	24.1 24.3	10.1	0.0 0.0	39.4 39.7	8.1 8.3	0.0 0.0
9.0 9.2	20.6	0.2 0.2	24.5	10.1 10.0	0.0	39.9	8.5	0.0
9.5	21.0	0.2	24.8	9.8	0.0	40.2	8.5	0.0
9.7	21.1	0.2	25.1	9.5	0.0	40.4	8.5	0.0
10.0	20.9	0.2	25.3	9.1	0.0	40.7	8.4	0.0
10.2	20.4	0.2	25.6	8.5	0.0	41.0	8.3	0.0
10.5	19.7	0.2	25.9	7.9	0.0	41.2	8.0	0.0
10.8	18.8	0.2	26.1	7.2	0.0	41.5	7.7	0.0
11.0	17.6	0.1	26.4	6.4	0.0	41.7	7.4	0.0
11.3	16.3	0.1	26.6	5.6	0.0	42.0	7.0	0.0
11.5	14.8	0.1	26.9	4.7	0.0	42.2	6.6	0.0
11.8	13.2	0.1	27.1	3.7	0.0	42.5	6.1	0.0
12.0	11.5	0.1	27.4	2.8	0.0	42.8	5.5	0.0
12.3	9.7	0.0	27.6	1.8	0.0	43.0	5.0	0.0
12.5	7.8	0.0	27.9	0.8	0.0	43.3	4.4	0.0
12.8	6.0	0.0	28.2	0.3	0.0	43.5	3.7	0.0
13.1	4.1	0.0	28.4	1.3	0.0	43.8	3.1	0.0
13.3	2.2	0.0	28.7	2.2	0.0	44.0	2.4	0.0
13.6	0.4	0.0	28.9	3.2	0.0	44.3	1.7	0.0
13.8	1.4	0.0	29.2	4.1	0.0	44.5	1.1	0.0
14.1	3.1	0.0	29.4	4.9	0.0	44.8	0.4	0.0
14.3	4.7 6.2	0.0 0.0	29.7 30.0	5.7 6.5	0.0	45.1 45.3	0.3	0.0 0.0
14.6 14.8	7.5	0.0	30.0	6.5 7.1	0.0 0.0	45.3 45.6	0.9 1.6	0.0
15.1	7.5 8.7	0.0	30.5	7.7	0.0	45.8	2.2	0.0
10.1	0.1	0.0	1 30.3	1.1	0.0	1 70.0	۷.۷	0.0

Vertical diagram at an azimuth of 66.9°

Dep (°)	Er (%)	ERP (W)	Dep (°)	Er (%)	ERP (W)	Dep (°)	Er (%)	ERP (W)
46.1	2.8	0.0	61.4	5.5	0.0	76.8	2.5	0.0
46.3	3.4	0.0	61.7	5.5	0.0	77.1	2.5	0.0
46.6	3.9	0.0	62.0	5.5	0.0	77.3	2.5	0.0
46.8	4.4	0.0	62.2	5.4	0.0	77.6	2.6	0.0
47.1	4.9	0.0	62.5	5.4	0.0	77.8	2.6	0.0
47.4	5.3	0.0	62.7	5.3	0.0	78.1	2.6	0.0
47.6	5.7	0.0	63.0	5.2	0.0	78.3	2.6	0.0
47.9	6.1	0.0	63.2	5.1	0.0	78.6	2.6	0.0
								0.0
48.1	6.4	0.0	63.5	5.0	0.0	78.8	2.6	
48.4	6.6	0.0	63.7	4.9	0.0	79.1	2.5	0.0
48.6	6.9	0.0	64.0	4.7	0.0	79.4	2.5	0.0
48.9	7.0	0.0	64.3	4.6	0.0	79.6	2.5	0.0
49.2	7.1	0.0	64.5	4.4	0.0	79.9	2.5	0.0
49.4	7.2	0.0	64.8	4.3	0.0	80.1	2.5	0.0
49.7	7.2	0.0	65.0	4.1	0.0	80.4	2.4	0.0
49.9	7.2	0.0	65.3	3.9	0.0	80.6	2.4	0.0
50.2	7.2	0.0	65.5	3.7	0.0	80.9	2.4	0.0
50.4	7.1	0.0	65.8	3.5	0.0	81.2	2.3	0.0
50.7	6.9	0.0	66.0	3.3	0.0	81.4	2.3	0.0
50.9	6.8	0.0	66.3	3.1	0.0	81.7	2.2	0.0
51.2	6.5	0.0	66.6	2.9	0.0	81.9	2.2	0.0
51.5	6.3	0.0	66.8	2.7	0.0	82.2	2.2	0.0
51.7	6.0	0.0	67.1	2.5	0.0	82.4	2.1	0.0
52.0	5.7	0.0	67.3	2.3	0.0	82.7	2.1	0.0
52.2	5.4	0.0	67.6	2.1	0.0	82.9	2.0	0.0
52.5	5.0	0.0	67.8	1.9	0.0	83.2	2.0	0.0
52.7	4.7	0.0	68.1	1.7	0.0	83.5	1.9	0.0
53.0	4.7	0.0	68.4	1.5	0.0	83.7	1.9	0.0
53.2	3.9	0.0	68.6	1.3	0.0	84.0	1.8	0.0
53.5	3.4	0.0	68.9	1.1	0.0	84.2	1.7	0.0
53.8	3.0	0.0	69.1	0.9	0.0	84.5	1.7	0.0
54.0	2.6	0.0	69.4	0.7	0.0	84.7	1.6	0.0
54.3	2.1	0.0	69.6	0.5	0.0	85.0	1.6	0.0
54.5	1.7	0.0	69.9	0.3	0.0	85.2	1.5	0.0
54.8	1.2	0.0	70.1	0.2	0.0	85.5	1.5	0.0
55.0	0.8	0.0	70.4	0.0	0.0	85.8	1.4	0.0
55.3	0.4	0.0	70.7	0.2	0.0	86.0	1.3	0.0
55.6	0.1	0.0	70.9	0.4	0.0	86.3	1.3	0.0
55.8	0.5	0.0	71.2	0.5	0.0	86.5	1.2	0.0
56.1	0.9	0.0	71.4	0.7	0.0	86.8	1.2	0.0
56.3	1.3	0.0	71.7	0.8	0.0	87.0	1.1	0.0
56.6	1.7	0.0	71.9	1.0	0.0	87.3	1.1	0.0
56.8	2.1	0.0	72.2	1.1	0.0	87.6	1.0	0.0
57.1	2.4	0.0	72.4	1.2	0.0	87.8	1.0	0.0
57.3	2.8	0.0	72.7	1.4	0.0	88.1	0.9	0.0
57.6	3.1	0.0	73.0	1.5	0.0	88.3	0.9	0.0
57.9	3.4	0.0	73.2	1.6	0.0	88.6	0.9	0.0
58.1	3.7	0.0	73.5	1.7	0.0	88.8	0.8	0.0
58.4	4.0	0.0	73.7		0.0	89.1	0.8	0.0
			1	1.8				
58.6	4.2	0.0	74.0	1.9	0.0	89.3	0.8	0.0
58.9	4.4	0.0	74.2	2.0	0.0	89.6	0.8	0.0
59.1	4.6	0.0	74.5	2.0	0.0	89.9	0.8	0.0
59.4	4.8	0.0	74.8	2.1	0.0	90.1	0.6	0.0
59.6	5.0	0.0	75.0	2.2	0.0	90.4	0.7	0.0
59.9	5.1	0.0	75.3	2.3	0.0	90.6	0.7	0.0
60.2	5.2	0.0	75.5	2.3	0.0	90.9	0.7	0.0
60.4	5.3	0.0	75.8	2.4	0.0	91.1	0.7	0.0
60.7	5.4	0.0	76.0	2.4	0.0	91.4	0.7	0.0
60.9	5.4	0.0	76.3	2.4	0.0	91.6	0.7	0.0
61.2	5.5	0.0	76.5	2.5	0.0	91.9	0.8	0.0